



Cycling Event



Background

Grounded Events have been working through the feasibility of incorporating a cycle into the programme for 2019.

A feasibility study was conducted at the 2018 event with the aim of utilising the existing Brighton Marathon road closures with the idea of the Cycle going off immediately prior to the 10km.

The venue for start and finish of the ride would be Hove Lawns.

Running can be a daunting prospect for those with a basic level of fitness or with specific injuries that prevent them from training for a 10km or marathon. A cycling event of 50km provides an opportunity for these people to complete a realistic and manageable challenge,

Although a 50km ride may not appeal to all serious cyclists and sportive fans, the prospect of riding on closed roads in the centre of Brighton will still appeal to a lot of keen cyclists, or people who enjoy cycling as a leisure activity, or who might see this event as a first step towards entering a longer cycling challenge in the future.

Hosting a cycling event will encourage people to utilise their bike as part of their training, their daily commute and as part of their day to day lives, which is of benefit to the City as well as participants' health.



Background

This document was produced in August 2018 to be used in discussion with the Events Team, Highways department, Brighton and Hove Buses, SECAMb, Royal Sussex County Hospital, Sussex Police and East Sussex Fire and Rescue Services.



Background

Numbers

- Target number of 1600 riders
- Capacity controlled

Rider profile

861

- Mixed abilities from competitive cyclist through to absolute beginner expected
- Survey shows 50% of participants will use the event to raise funds for local causes

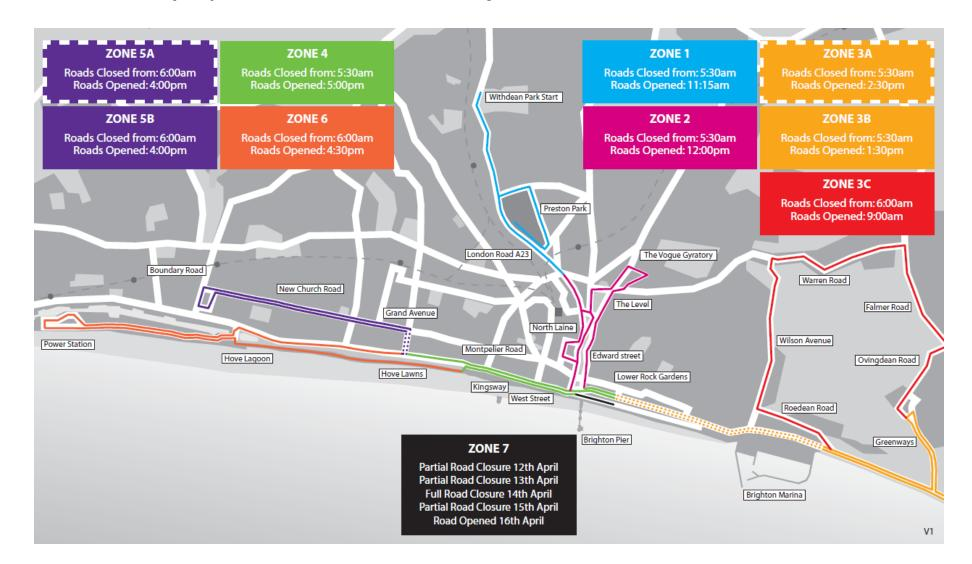
Expected catchment area

- Brighton
- East & West Sussex

Minimum speed for all riders ensuring no disruption to the existing Brighton Marathon Weekend events



The Route Overview – the majority of the route uses current Brighton Marathon route





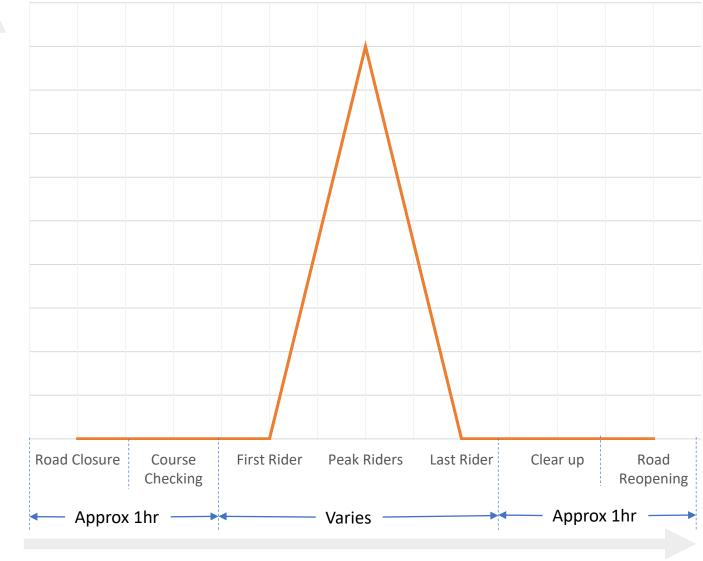
Key times – current road closure times extended to allow for an earlier set-up; road re-opening times will not change

Zone	Road Closure & course check from	First Rider	Last Rider	Marathon/10k First runner	Rd Open
1	05:30	07:16	07:44	09:03	11:15
2	05:30	07:02	07:52	09:07	12:00
За	05:30	07:27	08:05	10:08	14:30
3b	05:30	07:31	08:10	10:19	13:30
3c	06:00	07:40	08:33	NA	09:00
4	05:30	07:00	08:54	09:21 (10km)	17:00
5	06:00	07:50	09:15	10:52	16:00
6	06:00	08:04	09:47	11:20	16:30



Typical rider density

Rider density





Route Management

Marathon Management integration

- Zone teams
- Venue team at Hove Lawns
- Event control
- Resident comms

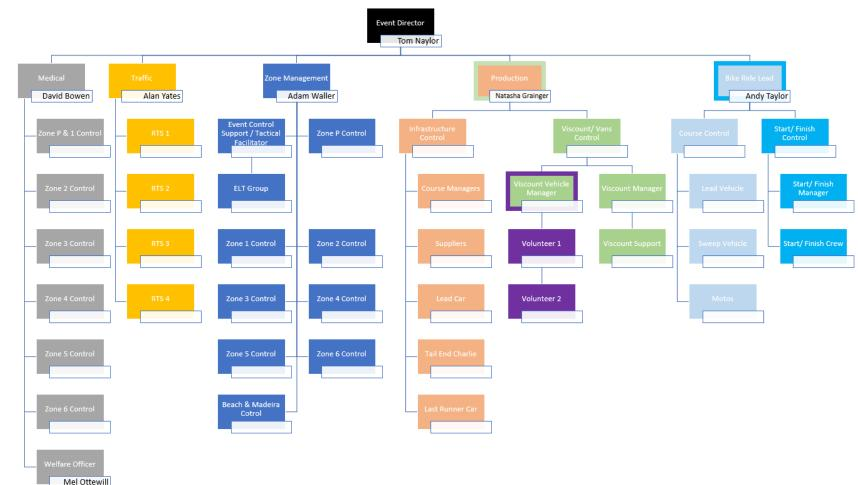
Dedicated bike team

202

Check route

Course checking procedures

- In advance (potholes)
- On the day





Scope of Considerations

GEC is in the process of working through a scope of considerations and contacting the following groups:

- 1. Residential access
- 2. Hospital access & shift change
- 3. Buses
- 4. Local businesses
- 5. Diversion routes
- 6. Participant parking

The Bike Ride Route encompasses the Brighton Marathon route with an additional 8km section in Ovingdean, Woodingdean and Whitehawk.

Throughout September, October and November GEC will be meeting with the groups affected and working with them to ensure there is minimal disruption.



1. Managed Access

The route will be stewarded by a team of MOTO marshals from the National Escort Group (NEG)

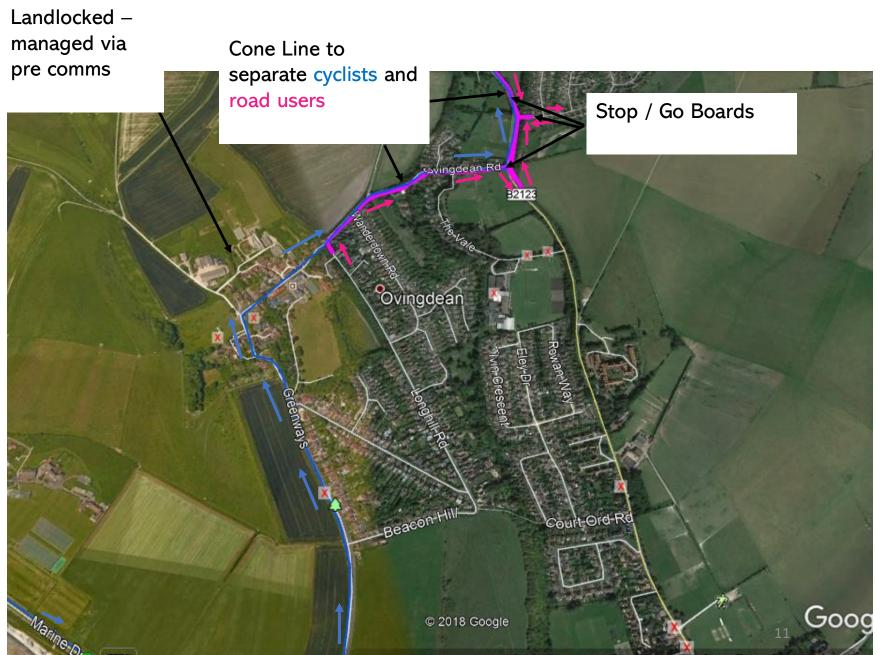
This team will be responsible for ensuring the route is safe and will help maintain the integrity of the cone line to divide cyclists and motor traffic on the opposite carriageway.

MOTO's will also have the responsibility of helping to manage access throughout the period of the lane closures to ensure emergency vehicles or those we perceive to require access prior to the reopening's can get to where they need to get to.

Vehicles can only be facilitated in the direction of flow and at the same speed as the cyclists to ensure the safety of our participants.



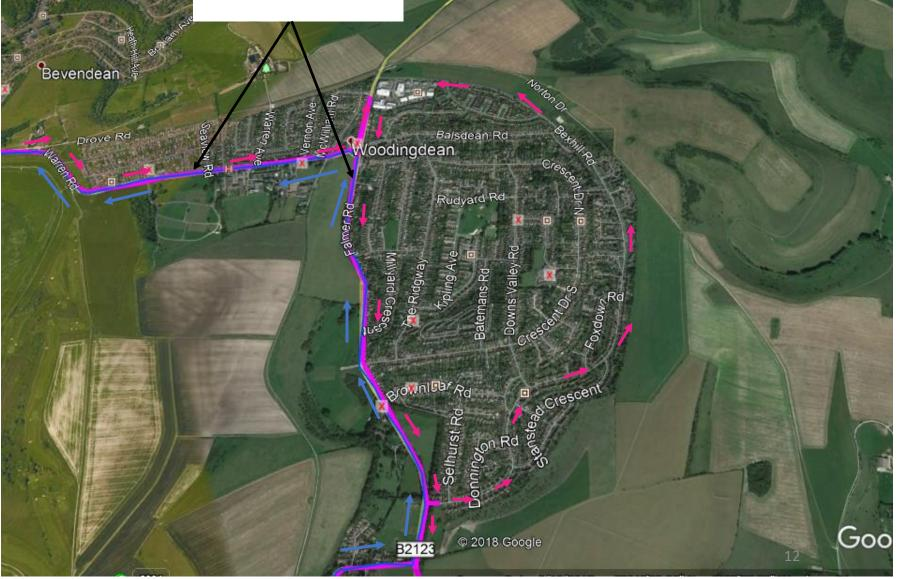
Local Access – Ovingdean





Cone Line to separate cyclists and road users







Access – Warren Rd / Wilson Ave

May Rd

Manoi

B2066

B2137 😐

End of Sector 3

Pankhurst Ave vie Ra

Pron Ko

Kemptown

Tels Mound

A259

Donald Hall Felo Ad

Cone Line to separate cyclists and road users

Drove Rd

ren Ro

Ros

VIIISON AU

© 2018 Google







Access – Roedean Rd





2. Access – Marina and Hospital

Warren Road/Elm Grove Freshfield Road Manor Hill Manor Way Whitehawk Road Roedean Rd Wilson Ave

Other considerations:

• Shift changes





3. Buses

Routes affected

- Route:
 - 2 suspended till 13:00
 - 22 diverted to pick up Rottingdean
 - 27 on diversion from normal
 - 12 coast route on diversion
 - 14 coast route on diversion



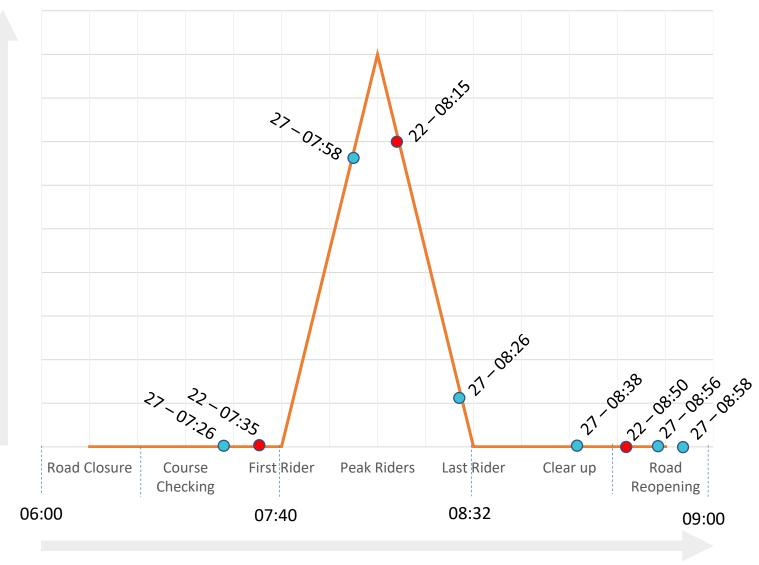


Warren Rd – rider density

• 27 – Not stopping at Warren Rd stops

• 22 – Stopping at Warren Rd

Rider density 14 – Coastal Service. 15 mins frequency $\stackrel{N}{\rightrightarrows}$ 12 – Coastal Service. 15 mins frequency

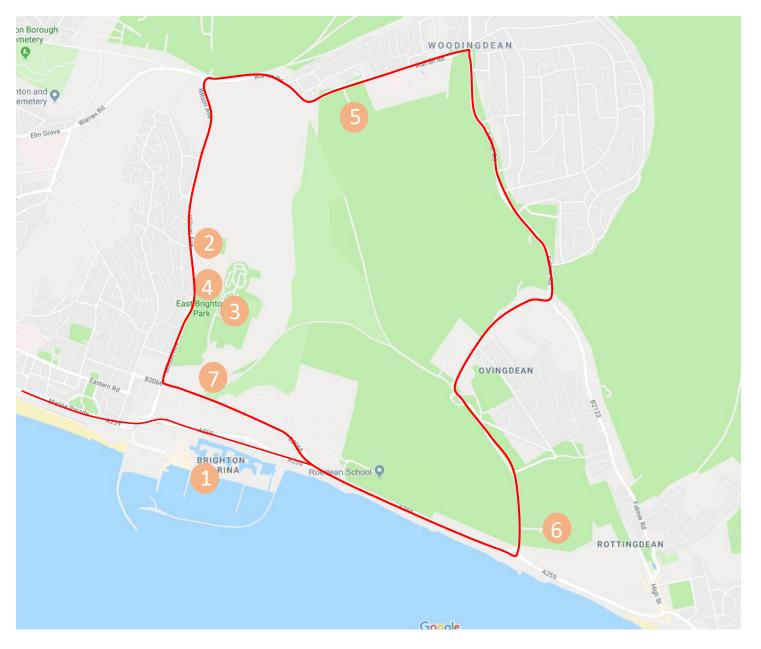


Brighton Marathon® 7 252 252 / ШЕЕКЕЛД 2 way vehicle flow-**Buses** DOWNSWAY 128.4m Ф Potential holding area o n annan annan annan anna gl Bowns Hotel U 50 Buses only Westbound (Stewarded access) F 14 B١ Z١ 131,9m Eastbound flow only 10 8 9 с, Local access only 2 Bus hold position (stewarded) South bound only Garage Proceed when directed to do so Cone line to follow centre e How cross road to separate cycliete TCE NERTHERNORS Real Property in which the 546 (BRRRN) of road to separate cyclists C, and cars Cone line to follow centre of road to separate cyclists WARREN ROAD. 144 and cars PO ፕ 116 6449 -542 66 542a Shelter 125.3m 18

٠

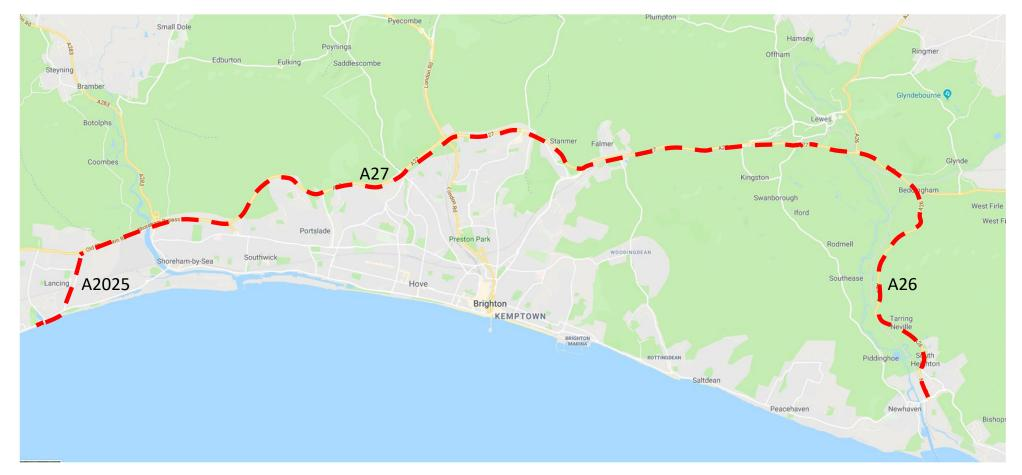


- 4. Local businesses
- 1 Marina
- 2 Veolia Waste Site
- 3 Caravan Club Site
- 4 Leisure Centre
- 5 Care home, Bupa Hospital & library
- 6 Blind Veterans College
- 7 Golf Course





5. Diversion Route – east/west





6. Participant Parking

Will use existing sites used for Brighton Marathon (these are TBC for the 2019 event). In 2018, the locations used were:

- American Express Community Stadium
- Sussex University Falmer
- Brighton Race Course
- Mill Road

Show by starred locations on the map

P&R locations to the West of Brighton are currently being explored for a Bike Ride specific location

